


N Lynn Street Esplanade







Original Concepts (2010-11)



THE ROSSLYN ESPLANADE

N. Lynn Street - Concept Plan









Original Concepts (2010-11)







Rosslyn Circle Intersection

Before

During















Lynn Street Esplanade


Before



During



After





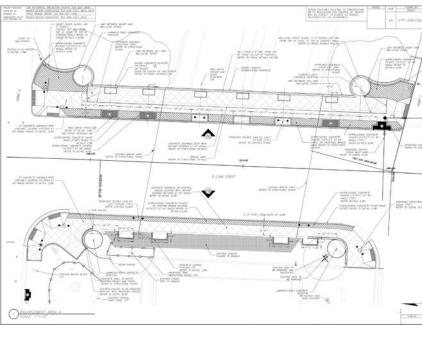


Lynn Street Concept to Construction

Concept



Drawings



Construction

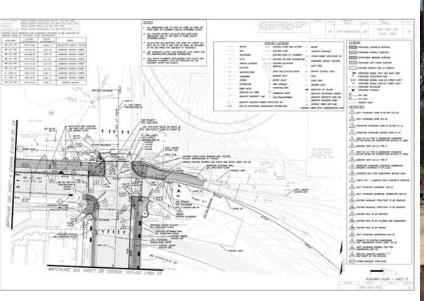






Custis to Mt Vernon Connector

Before



During



After








Custis Trail on US 29

Before














Custis Trail Looking West

Before



During



After








Custis Trail Concept to Construction

Before

Proposed











Design Details
















Design Details











Protected Crossings Streetscaping

Iconic Art Installation

Gateway Features

Eco-counter Totem





Thank You

Toole Design staff want to thank everyone at Arlington County for their leadership, support, and help during the many years this project was active; numerous agencies played a key role in planning, design, and construction. We also thank the Virginia Department of Transportation for their collaboration.





